## EXHIBITS

#### EXHIBIT A MAP OF LOCATIONS



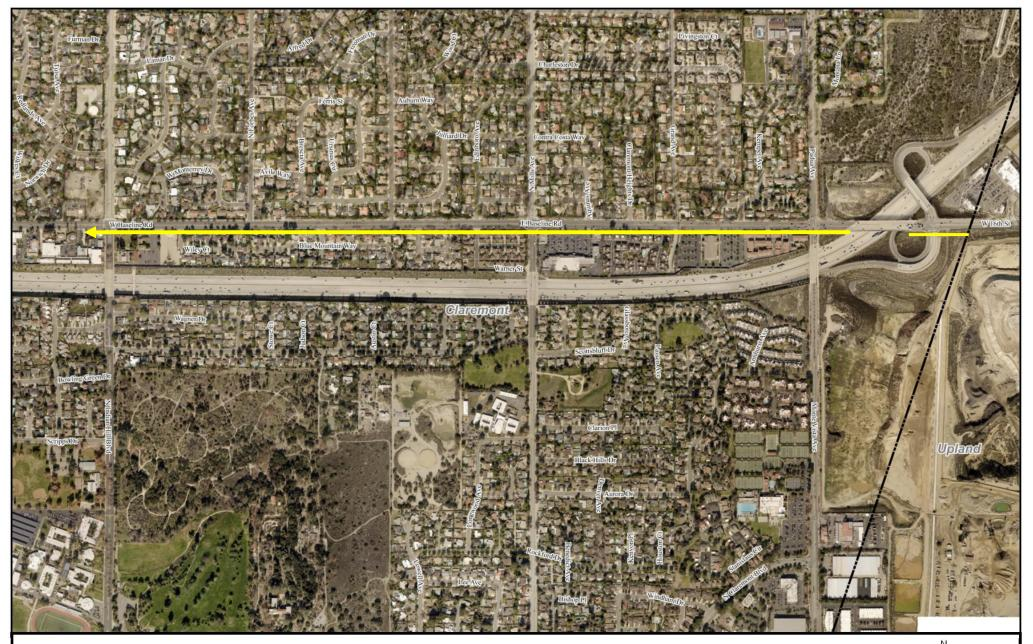


# Monte Vista Av

Base Line Road to City Boundary



Scale: 1 in = 500ft Printed 3/13/2025



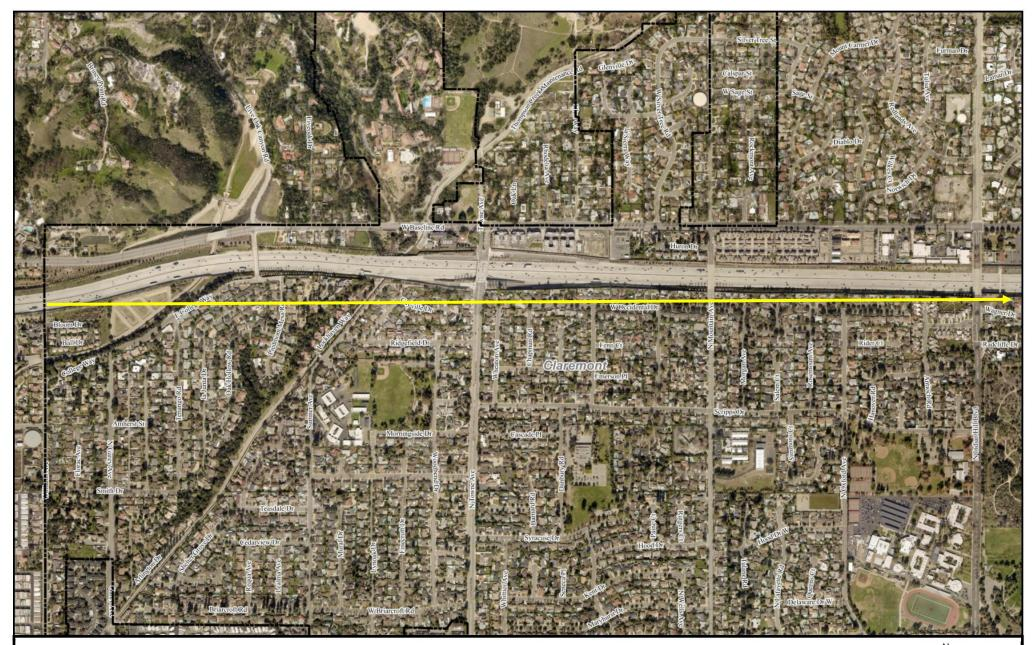
### **Base Line Road**







Scale: 1 in= 900ft Printed 3/13/2025



Base Line Road



Indian Hill Blvd to Western City Boundary



Scale: 1 in= 950ft Printed 3/13/2025



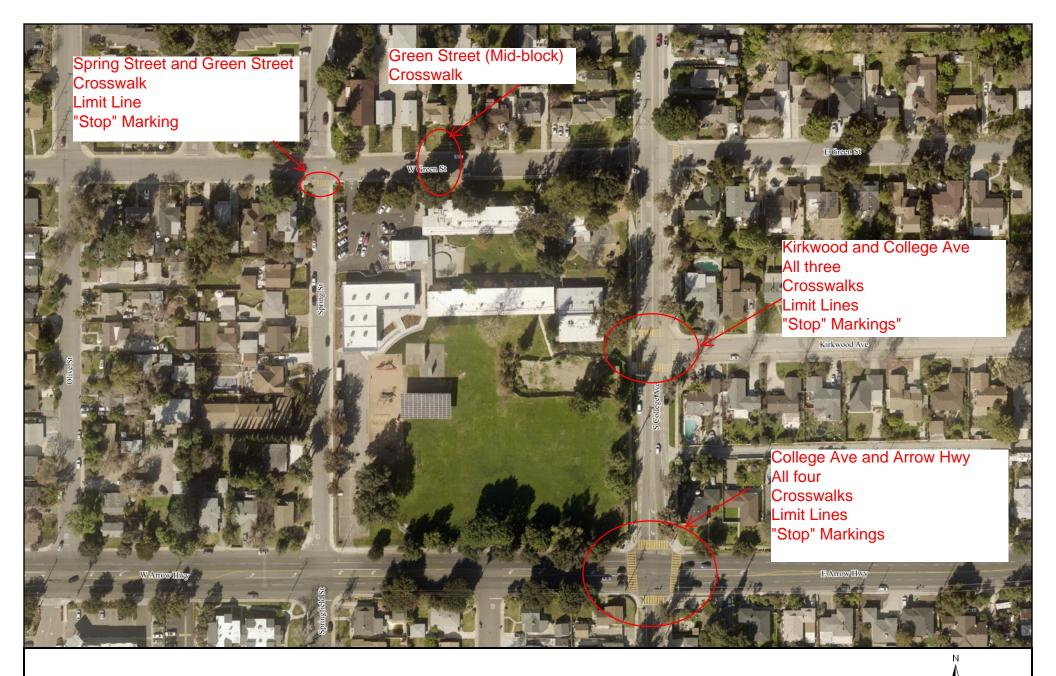


#### San Jose Ave

Eastern City Boundary to Indian Hill Blvd

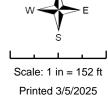


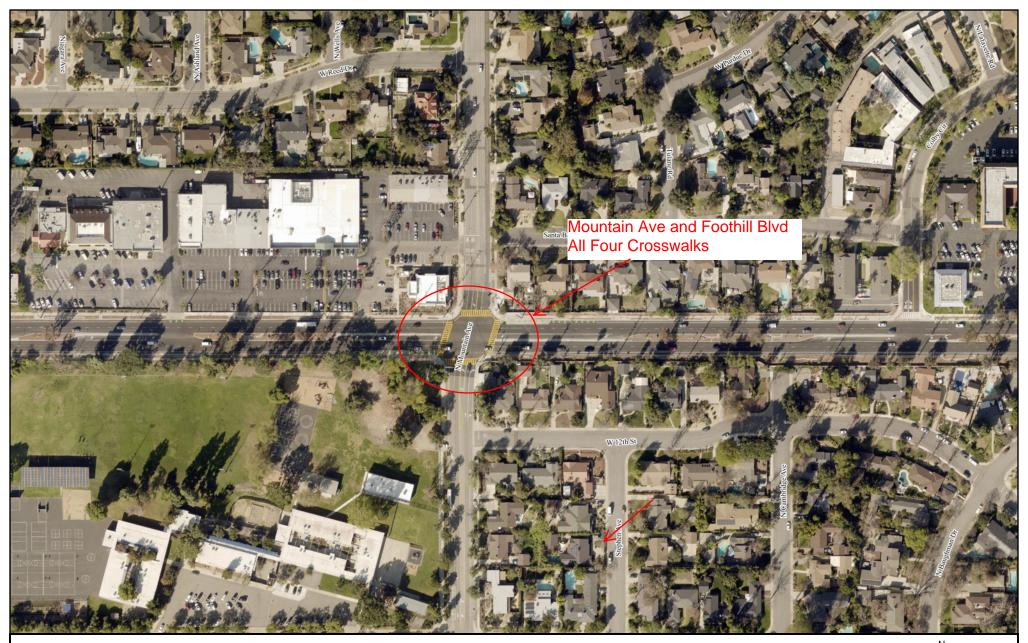
Scale: 1 in= 350ft Printed 3/13/2025 EXHIBIT B MAP OF SCHOOL CROSSWALKS




### **Oakmont Elementary School**

120 W. Green Street





### Mountain Ave and Foothill Blvd

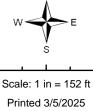








665 N. Mountain Ave



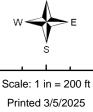






# **Condit Elementary School**

1750 N. Mountain Ave



Scripps Dr and Indian Hill Blvd Crosswalk Limit Line "Stop" Marking

Scripps Dr and Oxford Avenue All four Crosswalks Limit Line "Stop" Markings

ripps Dr

Indian Hill Blvd @ CHS Entrance Crosswalk


Oxford Ave and Hood Ave Oxford Ave and Delaware Dr Two Crosswalks

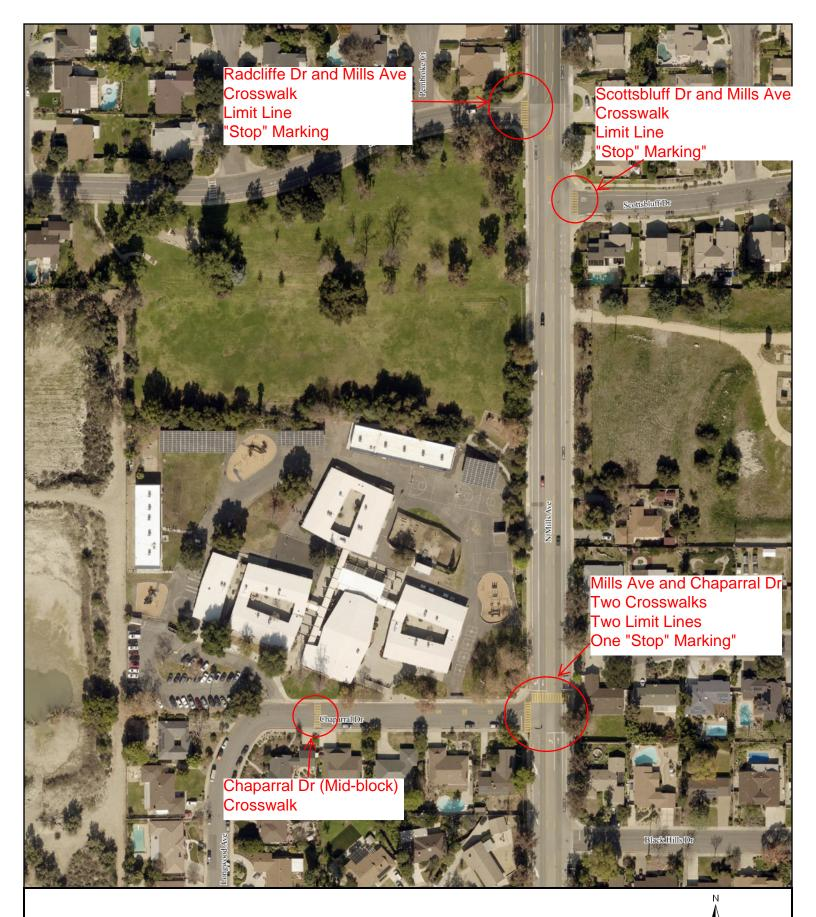
> Oxford Ave and Wellesley Dr Crosswalk Limit Line "Stop" Marking

# 1887

# **Claremont High School**

1601 Indian Hill Blvd





# **Chaparral Elementary School**

451 Chaparral Dr







# 1887

Vista Del Valle Elementary School

W S E Scale: 1 in = 250 ft

Printed 3/5/2025


550 Vista Dr



# LS 87

# **Sycamore Elementary School**

225 8th Street

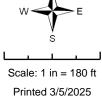







### **Sumner Danbury Elementary School**

1770 Sumner Ave

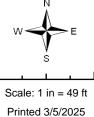






# San Antonio High School

125 W San Jose Avenue





s

Scale: 1 in= 200 tt